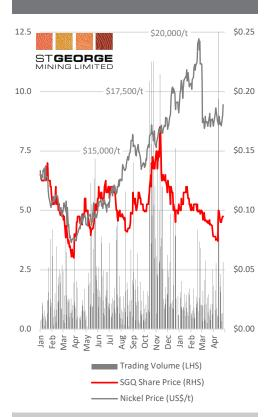




Company Research

3rd May 2021

Share Price	\$0.095
52-Week Range Market Capitalisation	\$0.071 - \$0.175 \$48.0m
Shares Outstanding Listed Options	503.5m Nil
Cash (as at 31 th Mar 2021 Enterprise Value	\$2.2m \$13.4m
Top 20 shareholders	23%
Board John Prineas John Dawson Sarah Shipway	Executive Chairman Non-Executive Director Non-Executive Director
Management Dave O'Neil Charles Wilkinson Sarah Shipway	Exploration Manager Technical Consultant Company Secretary
Sarah Shipway	Company Secretary



St George Mining Ltd (ASX: SGQ) is a mineral exploration company, currently focused on the Mt Alexander nickel sulphide project, where it accumulates drilling successes and high-grade nickel-copper-cobalt-PGE sulphide discoveries. In consideration to its large size, Mt Alexander should be considered an exploration camp with multiple projects.

St GEORGE MINING LIMITED

Research Analyst: J-François Bertincourt

New High Grade Ni-Cu Discovery – Could it Be the Big One?

New Discovery: On 14 April 2021,SGQ announced the initial results of drill hole MAD199. Testing a 19,320 Siemens electromagnetic (EM) conductor, 11 metres of nickel and copper sulphides were intersected from 334m downhole. The intercept includes a mix of blebby, disseminated, massive, matrix and stringer sulphides. While assays are pending, the average readings from portable XRF analysers gives the following data:

From	To	Interval	XRF Ni	XRF Cu	Sulphide Type
340.70m	342.12m	1.42m	1.11%	0.22%	Matrix and stringer
342.12m	343.40m	1.28m	7.34%	2.94%	Massive
343.40m	343.97m	0.57m	2.25%	2.12%	Matrix and stringer
343.97m	344.56m	0.59m	4.99%	4.74%	Massive
	Total	3.86m	3 94%	2.09%	

The tenor of the intercept is excellent and is in line to what SGQ has been drilling at the various prospects of the Mt Alexander project close to surface (Stricklands, Cathedrals and Investigators). The intercept should also include some significant cobalt and platinum group elements, to be confirmed by laboratory assays. The next question is how big could it be? The EM conductor has been modelled as having a length of 12m and a depth extent of 45m and there is more nearby.

Additional EM Targets: Two additional EM conductors (defined through downhole survey of drill hole MAD195) have been modelled in the vicinity: 1. 22,950 Siemens EM plate $20m \times 5m$; 2. 16,850 Siemens EM plate $9m \times 6m$. When combined, the conductors suggests the presence of a significant volume of high grade mineralisation.

Prospectivity at Depth: To supplement the surface EM surveys which have limited effectiveness beyond 250m/300m depth, magnetotelluric/audio-magnetotelluric surveys were completed at the Cathedrals Belt in 2020. Those surveys indicate that the intrusive unit has a depth extent in some areas in excess of 1.5km, indicating a large intrusive system and deep magmatic structures that have the potential to host significant mineralisation below the penetration of surface EM surveys.

Prospectivity to the West: 500m to the west at West End, the DHEM survey of MAD196 identified three strong off-hole conductors that are interpreted to have a massive sulphide source. The conductors are modelled with conductivity of 69,926 Siemens, 27,000 Siemens and 32,235 Siemens, respectively – conductivity that is notably higher than those EM conductors detected by MAD195. Drill hole MAD200 is currently underway to test those targets.

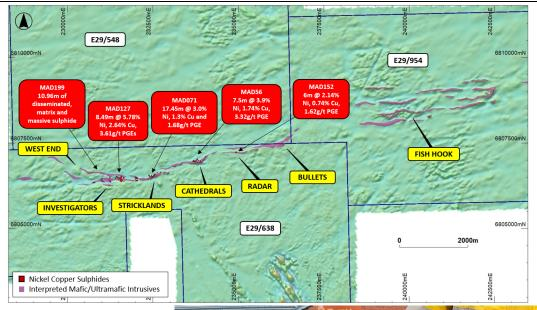
After discovering a number of high grade pods close to surface along the Cathedrals Belt, SGQ is aiming to discover larger accumulations of nickel-copper (+cobalt+PGE) mineralisation beyond the 300m depth level. These are still early days but the proof of concept is now confirmed and the targets are there to be drilled.

In parallel, SGQ is progressing the development of the Stricklands mineral resource (the closest one to surface) into a low-capex, low-opex, high margin operation. Development should be limited to simple open pit mining with ore being toll treated at nearby treatment infrastructure.

DISCLAIMER & DISCLOSURE OF INTEREST - This document is provided in good faith from sources believed to be accurate and reliable. Terra Studio Pty Ltd directors and employees do not accept liability for the results of any action taken on the basis of the information provided or for any errors or omissions contained therein. Readers should seek investment advice from their professional advisors before acting upon information contained herein. The views expressed in this document accurately reflect the personal views of Jean-François Bertincourt about the subject and its related securities. The author does not hold an economic interest in the securities included in this document. The production of this document has been sponsored by St George Mining Ltd.



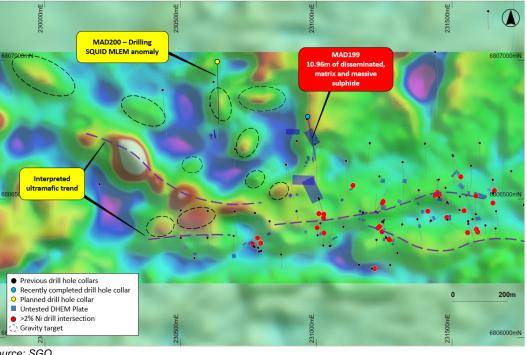
Mt Alexander Nickel-Copper Sulphide Project, Western Australia



Map (against magnetic RTP 1VD data) showing intrusives along the Cathedrals Belt and highlighting the continuation of high grade mineralisation to the west

Massive nickel-copper sulphides in MAD199; announced 14 April 2021





Plan view map of West End and Investigators showing recent gravity survey data (25m spacing) and prior drilling. Gravity highs are targets for potential areas of nickel-copper sulphides.

Source: SGQ.

DISCLAIMER & DISCLOSURE OF INTEREST - This document is provided in good faith from sources believed to be accurate and reliable. Terra Studio Pty Ltd directors and employees do not accept liability for the results of any action taken on the basis of the information provided or for any errors or omissions contained therein. Readers should seek investment advice from their professional advisors before acting upon information contained herein. The views expressed in this document accurately reflect the personal views of Jean-François Bertincourt about the subject and its related securities. The author does not hold an economic interest in the securities included in this document. The production of this document has been sponsored by St George Mining Ltd.